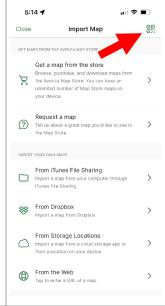


Step 1: Download Avenza Maps from your phone's app store. Avenza maps is on both iOS and Android.



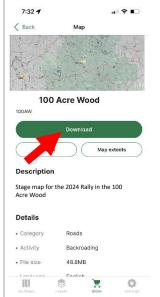
Step 4: Press the QR Code button in the upper right corner and scan this code:



store.avenza.com/products/2024-100-acre-wood-100aw-map

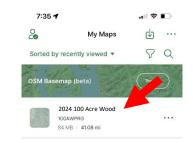


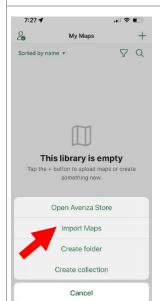
Step 2: Load the Avenza Maps application and click on the + icon to load a map.



Step 5: Press the Download button. The map will download from the Avenza store and begin to process. Once done it will be listed under "My Maps"

Load the 2024 map by tapping on it.

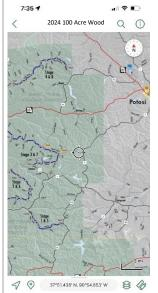




Step 3: Select Import Maps

You can also load the map from the web:

rally.100aw.org/2024map.pdf



Step 6: The map will be display a blue dot of your location, using your phone's GPS signal.

The map shows all of the stages, start/finish, controls, spectator locations, service areas, and Parc Expose & Ceremonial Finish.